

# Property Information



Final Contract to Include a 10% Buyer's Premium





329 Doerun Road Doerun, Georgia 31744

Tuesday, May 4, 2021 at 2:00 P.M.



(229) 890 - 2437







#### Introduction

Dear Prospective Bidders,

Weeks Auction Group is pleased to announce the Public Auction of the Estate of Christine Tyson Patterson which includes this 1,518 Sq.Ft. beautiful, farm house on 2 acres in Worth County.

This is a 4 bedroom and 2 bath farm house with two fireplaces. It also features a great yard, pond views, pecan trees, a metal shop, covered front porch, and back patio. This property is located on 329 Doerun Road, Doerun, Georgia.

Bidding for this property will open on April 20, 2021 at 10:00 a.m. eastern time and continue to May 4, 2021. Bidding will begin closing at 2:00 p.m. eastern time subject to auto extentions. All bidding for this property will be conducted on the Weeks Auction Group online bidding platform at <u>www.WeeksAuctionGroup.com</u>. Prior to placing any bids please read this Property Information Package along with the Bidding Terms and Conditions, and the Sample Purchase contract. All documents can be found online under the "Documents" tab.

Please don't hesitate to contact me if you have any question about the property, the auction process, or if you'd like to schedule a private showing of the property.

Sincerely, Weeks Auction Group, Inc.

Jimmy Fitzpatrick Auction Coordinator





Auction Date and Time:	May 4, 2021 at 2:00 P.M.
Open House Dates and Times:	Thursday, April 22, 2021 4:00 pm – 6:00 pm Saturday, May 1, 2021 10:00 am – 12:00 pm
For More Information Contact:	Jimmy Fitzpatrick Auction Coordinator Weeks Auction Group (229) 890-2437 Office (229) 221-9209 Cell Jimmy@BidWeeks.com

www.WeeksAuctionGroup.com



#### **Property Information**

Property Address: 329 Doerun Road, Doerun, Georgia 31744

Auction Date: May 4, 2021 at 2:00 P.M.

Property Size: 1,518 Sq. Ft

Assessor's Parcel Numbers: Worth - 00490018

**2020 Property Taxes:** \$859.83

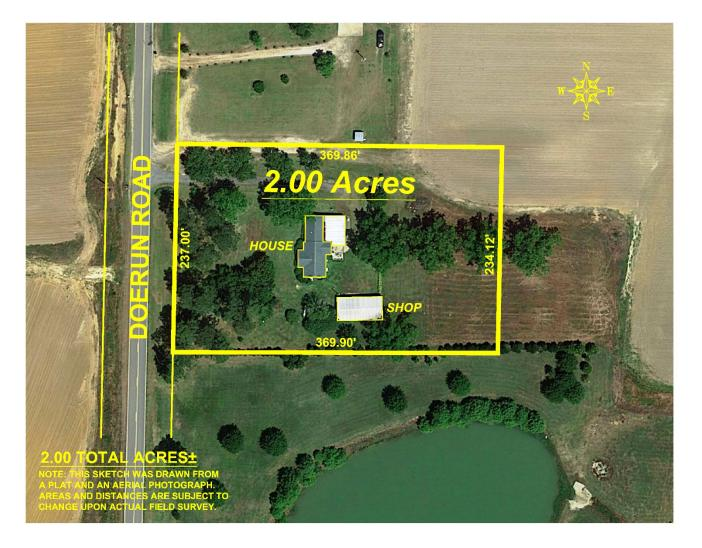
**Driving Directions:** In Doerun at the intersection of GA Hwy 133 / Broad Avenue and Doerun Road / Peachtree Street, travel north on Doerun Road / Peachtree Street for 3.8 miles to the property on the right. *"Watch for Auction Signs!"* 

#### Important Selling Features:

- 1,518 Sq. Ft. Farm House on 2 acres with metal shop
- 4 bedroom /2 bathroom
- Great yard, covered front porch, and large back patio
- Located in Worth County



#### **Aerial Map**



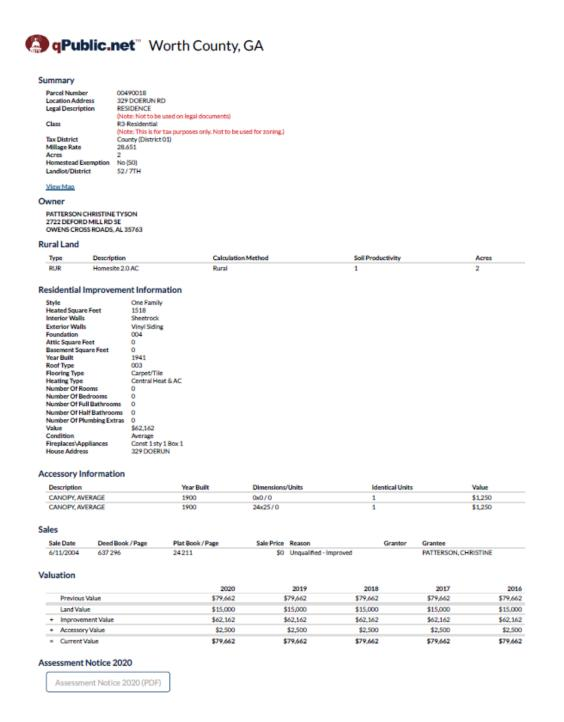


#### **Floor Plan**





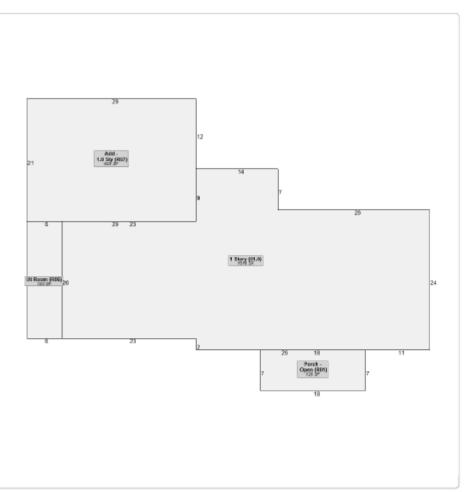
#### Tax Card Parcel – Page 1 Worth - 00490018





#### Tax Card Parcel – Page 2 Worth - 00490018

Sketches



No data available for the following modules: Land, Conservation Use Rural Land, Commercial Improvement Information, Mobile Homes, Prebill Mobile Homes, Permits, Photos.

The Worth County Assessor makes every effort to produce the most accurate information possible. No warranties, expressed or implied are provided for the data herein, its use or interpretation. The assessment information is from the last certified tax roll. All other data is subject to change.



GDPR Privacy Policy GDPR Privacy Notice

Last Data Upload: 2/26/2021, 7:22:40 AM

Version 2.3.108



#### Tax Map Parcel Worth - 00490018

### **qPublic.net** Worth County, GA



Last Data Uploaded: 2/26/2021 7:22:40 AM

Developed by Schneider

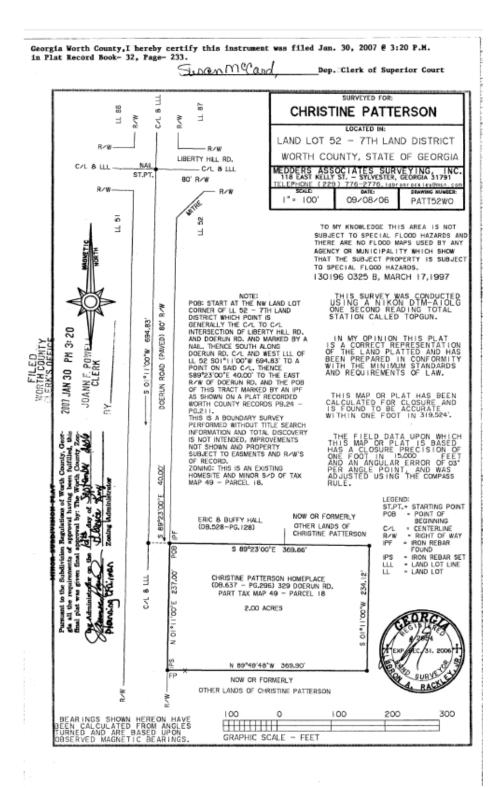


#### **Legal Description**

All that tract or parcel of land lying, situate, and being 2.00 acres in Land Lot 52 in the 7<sup>th</sup> Land District of Worth County, Georgia, more particularly described as follows: COMMENCE at northwest corner of said Land Lot 52; go thence South 01 degree 11 minutes 00 seconds West following the west land lot line along the center of the 80 foot public right of way of Doerun Road a distance of 694.83 feet; go thence South 89 degrees 23 minutes 00 seconds East a distance of 40.0 feet to an iron pin located on the east margin of the 80 foot public right of way of Doerun Road and the POINT OF BEGINNING; and from this POINT OF BEGINNING go thence South 89 degrees 23 minutes 00 seconds East a distance of 369.86 feet to a point which is the northeast corner of this tract; go thence South 01 degree 11 minutes 00 seconds West a distance of 234.12 feet to a point which is the southeast corner of this tract; go thence North 89 degrees 49 minutes 48 seconds West a distance of 369.90 feet to an iron pin set next to a fence post located on the east margin of the 80 foot public right of way of Doerun Road; go thence North 01 degree 11 minutes 00 seconds East along the east margin of the 80 foot right of way of Doerun Road a distance of 237.0 feet to an iron pin and the POINT OF BEGINNING. All according to a plat of survey prepared for Christine Patterson by Labron A. Rackley, Jr., Registered Land Surveyor, under date of September 8, 2006, approved as a minor subdivision plat by the Zoning Administration on September 12, 2006, and recorded in Plat Book 32, Page 233 in the Office of the Clerk of Superior Court of Worth County, Georgia. Said tract of land is known as the Christine Patterson homeplace and has a mailing address of 329 Doerun Road, Doerun, Georgia 31744



#### 2 Acre Plat Map



(229) 890-2437

www.WeeksAuctionGroup.com



# Go Bid Now!



## www.WeeksAuctionGroup.com

(229) 890-2437

www.WeeksAuctionGroup.com