CHICAGO TITLE INSURANCE COMPANY

COMMITMENT FOR TITLE INSURANCE

SCHEDULE A

COMMITMENT NUMBER: 66667.02(D)

1. **EFFECTIVE DATE:** September 13, 2019 at 5:00 P.M.

2. Policy to be issued:

(a) 2006 ALTA® Owner's Policy w/ GA Modifications

Proposed Insured: A NATURAL PERSON OR LEGAL ENTITY TO BE

FORMED OR DESIGNATED TO BE IDENTIFIED

Proposed Policy Amount: \$10,000.00

- 3. The estate or interest in the Land described or referred to in this commitment is FEE SIMPLE.
- 4. Title to the FEE SIMPLE estate or interest in the Land is at the Commitment Date vested in:

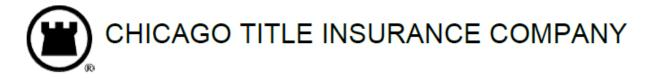
See Exhibit "C"

5. The Land is described as follows:

SEE EXHIBIT "A" ATTACHED HERETO.

This page is only a part of a 2016® ALTA Commitment for Title Insurance issued by Chicago Title Insurance Company. This Commitment is not valid without the Notice; the Commitment to Issue Policy; the Commitment Conditions; Schedule A; Schedule B, Part I-Requirements; Schedule B, Part II-Exceptions; and a counter-signature by the Company or its issuing agent that may be in electronic form.





SCHEDULE A (cont.)

TRINITY TITLE INSURANCE AGENCY, INC.

Countersigned at Decatur, Georgia

Authorized Officer or Agent

This page is only a part of a 2016® ALTA Commitment for Title Insurance issued by Chicago Title Insurance Company. This Commitment is not valid without the Notice; the Commitment to Issue Policy; the Commitment Conditions; Schedule A; Schedule B, Part I-Requirements; Schedule B, Part II-Exceptions; and a counter-signature by the Company or its issuing agent that may be in electronic form.



SCHEDULE B, PART I - REQUIREMENTS

All of the following Requirements must be met:

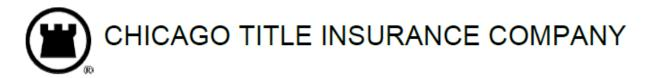
- 1. The Proposed Insured must notify the Company in writing of the name of any party not referred to in the Commitment who will obtain an interest in the Land or who will make a loan on the Land. The Company may then make additional Requirements or Exceptions.
- 2. Pay the agreed amount for the estate or interest to be insured.
- 3. Pay the premiums, fees, and charges for the Policy to the Company.
- 4. Documents satisfactory to the Company that convey the Title to be insured must be properly authorized, executed, delivered, and recorded in the Public Records, to wit:
 - a) Warranty Deed, from THE TRUST FOR PUBLIC LAND, A NON-PROFIT CALIFORNIA PUBLIC BENEFIT CORPORATION D/B/A THE TRUST FOR PUBLIC LAND (INC.) to A NATURAL PERSON OR LEGAL ENTITY TO BE FORMED OR DESIGNATED TO BE IDENTIFIED pursuant to proper authority.

Note: In connection with establishing proper authority, the Company must be provided the following:

- i) Resolution of the board of directors, managing member(s) or general partner, as applicable, of the grantor authorizing the sale of the subject property;
- ii) A copy of the partnership agreement or operating agreement, as applicable, of the grantor;
- iii) Incumbency Certificate setting forth the names and signatures of the officers of the corporation authorized to execute documents in connection with the sale of the subject property;
- iv) A Certificate of Good Standing issued by the Secretary of State of the jurisdiction in which the grantor is formed;
- v) Any further documentation required by the Company upon review of the above referenced documentation submitted by the grantor.

This page is only a part of a 2016® ALTA Commitment for Title Insurance issued by Chicago Title Insurance Company. This Commitment is not valid without the Notice; the Commitment to Issue Policy; the Commitment Conditions; Schedule A; Schedule B, Part I-Requirements; Schedule B, Part II-Exceptions; and a counter-signature by the Company or its issuing agent that may be in electronic form.



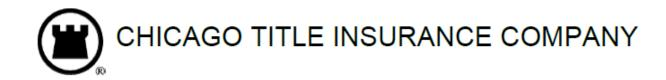


SCHEDULE B, PART I – (cont.)

- 5. If any party to the transaction is an artificial person, proof satisfactory to the Company that it is legally formed, in existence and in good standing, that the transaction has been duly
 - authorized and that the persons who will execute the documents have been authorized to do so.
- 6. Payment of all taxes and assessments assessed against the Land which are due and payable, to wit: shown as "to be paid", if any, on the Tax Information chart shown at the end of this Section.
- 7. Payment of all charges or assessments which are due and payable for water, sewer, sanitary services, garbage, or other utilities or services for which the county or municipality in which the Land in located has a lien.
 - NOTE: Water bill payment cannot be satisfied solely by the production of an affidavit from the seller or borrower, but requires separate verification with the appropriate county, municipality and/or service providers.
- 8. The following must be furnished in form and substance satisfactory to the Company to delete or amend (in accordance with the facts established) the Exceptions set forth on Schedule B, Part II:
 - a) As to Exception Numbers 3 and 4: Receipt of a current accurate survey and surveyor's inspection report on the Land
 - b) As to Exception Number 5: Receipt of satisfactory proof in affidavit form establishing who is in possession of the Land, and under what right.
 - c) As to Exception Number 6: (i) Satisfactory proof that improvements and/or repairs or alterations to the Land are completed; that contractors, subcontractors, laborers and materialmen are paid in full at the agreed price or (ii) if the loan is a construction loan, satisfactory proof that no work has begun, no materials delivered, no tools or equipment furnished and no services rendered on or with respect to the Land.

This page is only a part of a 2016® ALTA Commitment for Title Insurance issued by Chicago Title Insurance Company. This Commitment is not valid without the Notice; the Commitment to Issue Policy; the Commitment Conditions; Schedule A; Schedule B, Part I-Requirements; Schedule B, Part II-Exceptions; and a counter-signature by the Company or its issuing agent that may be in electronic form.





SCHEDULE B, PART I – (cont.)

- d) As to Exception Numbers 2 and 7: Receipt of satisfactory proof of payment of all taxes, charges, assessments, levied and assessed against the Land, which are due and payable, together with an affidavit from the owner of the Land as of the date of the insured instrument, stating that all taxes, charges, assessments, levied and assessed against the Land which are due and payable have been paid, and that said owner has no knowledge of any pending assessments.
- 9. The Commercial Real Estate Broker Lien Act applies to a sale, lease, option, or other transfer of commercial real estate; therefore, disclosure from the Seller and Buyer (Lessor and Lessee), in affidavit form stating (1) whether or not Broker's services have been engaged with regard to the management, sale, purchase, lease, option or other conveyance of any interest in the subject commercial real estate, and (2) whether or not a notice of lien for any such services has been received. Where the possibility of a right to file a Broker's lien exists, satisfaction (waiver, estoppel statement and payment) of such lien right must occur prior to or at closing. If not so satisfied, an exception to any such right to a Broker's lien will appear in Schedule B of the Policy.
- 10. Endorsements, if any, to be issued in connection with the proposed policy, are subject to the underwriting requirements of the Company.

Tax Information

Jurisdiction	Year	Parcel/Bill No.	Amount	Status
Gordon County	2019	039-109B	\$518.46	Due

This page is only a part of a 2016® ALTA Commitment for Title Insurance issued by Chicago Title Insurance Company. This Commitment is not valid without the Notice; the Commitment to Issue Policy; the Commitment Conditions; Schedule A; Schedule B, Part I-Requirements; Schedule B, Part II-Exceptions; and a counter-signature by the Company or its issuing agent that may be in electronic form.



SCHEDULE B, PART II - EXCEPTIONS

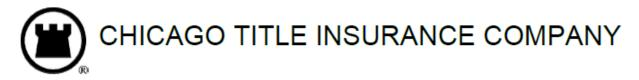
THIS COMMITMENT DOES NOT REPUBLISH ANY COVENANT, CONDITION, RESTRICTION, OR LIMITATION CONTAINED IN ANY DOCUMENT REFERRED TO IN THIS COMMITMENT TO THE EXTENTTHAT THE SPECIFIC COVENANT, CONDITION, RESTRICTION, OR LIMITATION VIOLATES STATE OR FEDERAL LAW BASED ON RACE, COLOR, RELIGION, SEX, SEXUAL ORIENTATION, GENDER IDENTITY, HANDICAP, FAMILIAL STATUS, OR NATIONAL ORIGIN.

The Policy will not insure against loss or damage resulting from the terms and provisions of any lease or easement identified in Schedule A, and will include the following Exceptions unless cleared to the satisfaction of the Company:

- 1. Any defect, lien, encumbrance, adverse claim or other matter that appears for the first time in the Public Records or is created, attaches, or is disclosed between the Commitment Date and the date on which all of the Schedule B, Part 1-Requirements are met.
- 2. All taxes for the year 2019, and subsequent years, not yet due and payable, and any additional taxes for the current year or any prior years resulting from a reassessment, amendment or re-billing of city or county taxes subsequent to the Commitment Date.
- 3. Any encroachment, encumbrance, violation, variation, or adverse circumstance affecting the Title that would be disclosed by an accurate and complete survey of the Land.
- 4. Easements, or claims of easements, not shown by the public records.
- 5. Rights or claims of parties in possession not shown by the public records.
- 6. Liens or rights to a lien, for services, labor or material heretofore or hereafter furnished, imposed by law and not shown by the Public Records.
- 7. Taxes or special assessments which are not shown as existing liens by the Public Records.
- 8. The policy does not insure the exact amount of acreage contained within the Land.

This page is only a part of a 2016® ALTA Commitment for Title Insurance issued by Chicago Title Insurance Company. This Commitment is not valid without the Notice; the Commitment to Issue Policy; the Commitment Conditions; Schedule A; Schedule B, Part II-Exceptions; and a counter-signature by the Company or its issuing agent that may be in electronic form.

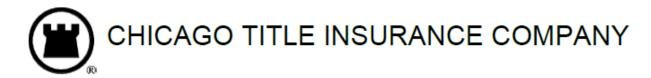




- 9. Matters shown on Subdivision of G. E. Whelchel's recorded in <u>Plat Book 1, Page 173</u>, Gordon County, Georgia records.
- Matters disclosed on ALTA/ASCM Land Title Survey for The Trust for Public Land and Chicago Title Insurance Company, dated June 23, 2008, by Armstrong Land Surveying, Inc., certified by Robert T. Armstrong, Georgia Registered Land Surveyor No. 1901.
- 11. Deed of Conservation Easement from The Trust for Public Land d/b/a The Trust for Public Land (Inc.) to Gordon County, dated march 1, 2011, filed March 7, 2011 in Deed Book 1695, page 447, Gordon County, Georgia records.

This page is only a part of a 2016® ALTA Commitment for Title Insurance issued by Chicago Title Insurance Company. This Commitment is not valid without the Notice; the Commitment to Issue Policy; the Commitment Conditions; Schedule A; Schedule B, Part I-Requirements; Schedule B, Part II-Exceptions; and a counter-signature by the Company or its issuing agent that may be in electronic form.





AS A MATTER OF INFORMATION:

Note: O.C.G.A. § 15-6-61(a)(10) requires a three inch (3") margin for the Clerk's use only at the top of the first page of all deeds and other documents to be recorded.

Note: O.C.G.A. § 48-7-128 et seq. requires a purchaser to withhold three percent (3%) of the purchase price or consideration paid if the seller or transferor is a non-resident of the State of Georgia. The purchaser's agent or the settlement agent must determine if the seller is a non-resident of the State of Georgia under said statute and subject to withholding. The Georgia Department of Revenue has prescribed forms to be used to determine if withholding is required and to submit the withheld funds to the department.

Note: This title insurance commitment does not provide **personal property tax information**, if any. However, if you need this information, we can provide a Personal Property Tax Certification Letter as a separate service.

Note: UCC Financing Statements filed affecting only personal property are not reflected in this title commitment. However, if you need this information, we can provide a UCC Certification Letter for any names/entities as requested, as a separate service.

INSTRUCTIONS FOR ELECTRONIC TRANSFER TAX DECLARATIONS IN GEORGIA

In Georgia, you must file a PT-61 Form (transfer tax declaration) with the deed. You must fill it out at http://www.gsccca.org/efiling/pt610/.

In order to fill out the form, you will need to collect from both the buyer and the seller their mailing addresses and permission to file the form on their behalf. The buyer should provide the address that they want their tax bill to be sent to. You will also have to fill in the purchase price of the land and tax is automatically calculated (\$.10 per \$100.00 of consideration or any part thereof). The website also has all exemptions from the tax available by a drop down window. Please forward a printout of the confirmation form with the deed as we must present it with the deed and payment of the tax at the time of recording the deed. Do not write on the confirmation form or the Clerk will refuse it.

This page is only a part of a 2016® ALTA Commitment for Title Insurance issued by Chicago Title Insurance Company. This Commitment is not valid without the Notice; the Commitment to Issue Policy; the Commitment Conditions; Schedule A; Schedule B, Part I-Requirements; Schedule B, Part II-Exceptions; and a counter-signature by the Company or its issuing agent that may be in electronic form.



Exhibit "A" (Page 1 of 2)

Parcel 6:

All that tract or parcel of land lying and being in Land Lots 264 and 277, 13th District, 3rd Section of Gordon County, Georgia, and being more particularly described as follows:

Commencing at the intersection of the easterly right of way of U.S. Highway 41 (60 foot right of way) and the southerly right of way of Chitwood Road (30 foot right of way); thence along said right of way of Chitwood Road North 70 degrees 42 minutes 41 seconds East, a distance of 155.23 feet to a point;

thence continuing along said right of way along a curve to the right, said curve having an arc distance of 123.33 feet, with a radius of 291.16 feet and being subtended by a chord bearing of North 81 degrees 25 minutes 03 seconds East at a distance of 122.41 feet to a point;

thence continuing along said right of way along a curve to the right, said curve having an arc distance of 150.52 feet, with a radius of 418.54 feet and being subtended by a chord bearing of South 69 degrees 44 minutes 33 seconds East at a distance of 149.71 feet to a point;

thence continuing along said right of way South 59 degrees 51 minutes 54 seconds East, a distance of 86.06 feet to point;

thence continuing along said right of way along a curve to the left, said curve having an arc distance of 40.47 feet, with a radius of 218.52 feet and being subtended by a chord bearing of South 60 degrees 07 minutes 02 seconds East at a distance of 40.41 feet to a 5/8" rebar;

said point being the POINT OF BEGINNING;

thence continuing along said right of way along a curve to the left, said curve having an arc distance of 98.83 feet, with a radius of 218.52 feet and being subtended by a chord bearing of South 78 degrees 22 minutes 45 seconds East at a distance of 97.99 feet to a point;

This page is only a part of a 2016® ALTA Commitment for Title Insurance issued by Chicago Title Insurance Company. This Commitment is not valid without the Notice; the Commitment to Issue Policy; the Commitment Conditions; Schedule A; Schedule B, Part I-Requirements; Schedule B, Part II-Exceptions; and a counter-signature by the Company or its issuing agent that may be in electronic form.



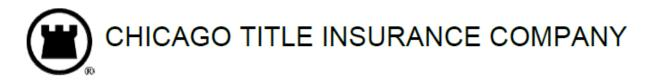


Exhibit "A" (Page 2 of 2)

thence continuing along said right of way along a curve to the left, said curve having an arc distance of 130.29 feet, with a radius of 418.79 feet and being subtended by a chord bearing of North 79 degrees 45 minutes 04 seconds East at a distance of 129.77 feet to a point;

thence continuing along said right of way along a curve to the left, said curve having an arc distance of 297.76 feet, with a radius of 833.64 feet and being subtended by a chord bearing of North 56 degrees 59 minutes 45 seconds East at a distance of 296.18 feet to a point;

thence continuing along said right of way North 41 degrees 27 minutes 51 seconds East, a distance of 48.19 feet to a point;

thence continuing along said right of way along a curve to the right, said curve having an arc distance of 51.22 feet, with a radius of 2,180.69 feet, and being subtended by a chord bearing of North 37 degrees 57 minutes 54 seconds East at a distance of 51.22 feet to a 5/8" rebar:

thence leaving said right of way South 50 degrees 34 minutes 42 seconds East, a distance of 227.11 feet to a 5/8" rebar;

thence South 38 degrees 36 minutes 39 seconds West, a distance of 323.46 feet to a 5/8" rebar;

thence South 01 degrees 36 minutes 08 seconds East, a distance of 573.25 feet to a 5/8" rebar:

thence South 88 degrees 23 minutes 52 seconds West, a distance of 504.52 feet to a 5/8" rebar;

thence North 01 degrees 36 minutes 08 seconds West, a distance of 743.22 feet to a 5/8" rebar on the southerly right of way of Chitwood Road (30 foot right of way); said point being the POINT OF BEGINNING.

Said tract or parcel containing 435,600 square feet or 10.00 acres.

This page is only a part of a 2016® ALTA Commitment for Title Insurance issued by Chicago Title Insurance Company. This Commitment is not valid without the Notice; the Commitment to Issue Policy; the Commitment Conditions; Schedule A; Schedule B, Part I-Requirements; Schedule B, Part II-Exceptions; and a counter-signature by the Company or its issuing agent that may be in electronic form.



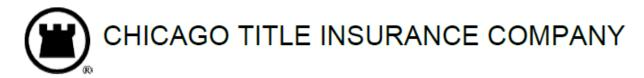


Exhibit "C" (vesting information)

Fee simple title is vested in THE TRUST FOR PUBLIC LAND, A NON-PROFIT CALIFORNIA PUBLIC BENEFIT CORPORATION D/B/A THE TRUST FOR PUBLIC LAND (INC.) by virtue of the following:

Limited Warranty Deed at <u>Deed Book 1538</u>, <u>page 439</u>, Gordon County, Georgia records; Limited Warranty Deed at <u>Deed Book 1538</u>, <u>page 447</u>, Gordon County, Georgia records; and Quitclaim Deed at <u>Deed Book 1538</u>, <u>page 454</u>, Gordon County, Georgia records.

This page is only a part of a 2016® ALTA Commitment for Title Insurance issued by Chicago Title Insurance Company. This Commitment is not valid without the Notice; the Commitment to Issue Policy; the Commitment Conditions; Schedule A; Schedule B, Part I-Requirements; Schedule B, Part II-Exceptions; and a counter-signature by the Company or its issuing agent that may be in electronic form.

