

North Carolina Department of Administration State Property Office

Machelle Sanders
Secretary

Tim Walton

Director

July 7, 2020

Daniel Bruton, Attorney at Law Bell, Davis, and Pitt 100 North Cherry Street, Suite 600 Winston-Salem, NC 27101

Re: Maple Ridge Farms, Inc. property
126.46 acres by conservation easement
Subdivision rights
DMS Site 94709
Moore's Fork Creek
Surry County, NC

Dear Mr. Bruton:

Thank you for discussing with me by phone on July 6th, 2020, the pending foreclosure sale of the above referenced property that is subject to a State of North Carolina conservation easement on behalf of your client, Mr. Mark Rogers, with Rogers Auction and Realty.

The State of North Carolina conservation easement that encumbers this site is for the benefit of the Division of Mitigation Services, (formerly the Ecosystem Enhancement Program), as required for compensatory mitigation with the US Army Corps of Engineers, Wilmington District.

Although not specifically stated in the conservation easement document, it is the policy of the State of NC and the Division of Mitigation Services to allow subdivision of the easement area based upon the individual parcels as set forth and identified in separate deeds, even when held by the same grantor. Therefore, it is permissible for the conservation easement area to be transferred with the underlying fee based upon the following deeded parcels in place at the time of acquisition by the State.

Inserted below is the section of the conservation easement that references the deeded parcels applicable to the possible subdivision of the conservation easement:

WHEREAS, Grantor owns in fee simple certain real property situated, lying, and being in Stewarts Creek Township, Surry County, North Carolina (the "Property"), and being more particularly described as that certain parcel of land containing approximately 408 +/- acres and being conveyed to the Grantor by deed as recorded in Deed Book 0426 at Page 1017, Deed Book 0504, Page 1127, Deed Book 0504, Page 1134 of the Surry County Registry, North Carolina; and

94709 Moore's Fork Creek Maple Ridge Farms, Inc., subdivision of easement cont.

The plat of record for the State of NC conservation easement is on the pages following this letter as further reference to the deeds of record.

I have also attached an aerial view of the easement area and a .kmz file to the email for additional reference.

You may contact me at <u>blane.rice@doa.nc.gov</u> or 919-787-5757 (mobile) if further assistance is needed regarding this matter.

Sincerely,

Blane Rice, DMS Manager State Property Office

cc: Mark Rogers, Rogers Realty & Auction Company, Inc.

Jeff Horton, DMS Property Specialist Ed Hajnos, Stewardship Program Manager Rachel Massa, Stewardship Program Tim Baumgartner, DMS Director Tim Walton, SPO Director

Plat Book 29, Pages 31-34 PLAT BOOK: <u>89</u> PAGE: 3 VICINITY MAP SHEET 3 Codionary Gardner 7/20/2018 SHEET 3 A CONSERVATION EASEMENT SURVEY FOR: THE STATE OF NORTH CAROLINA, NC DEPARTMENT OF ADMINISTRATION, ECOSYSTEM ENHANCEMENT PROGRAM, MOORES FORK-MAPLE RIDGE FARMS SPO FILE NUMBER:086-X & 086-Y EEP PROJECT 10:94701

SEAL L-4647

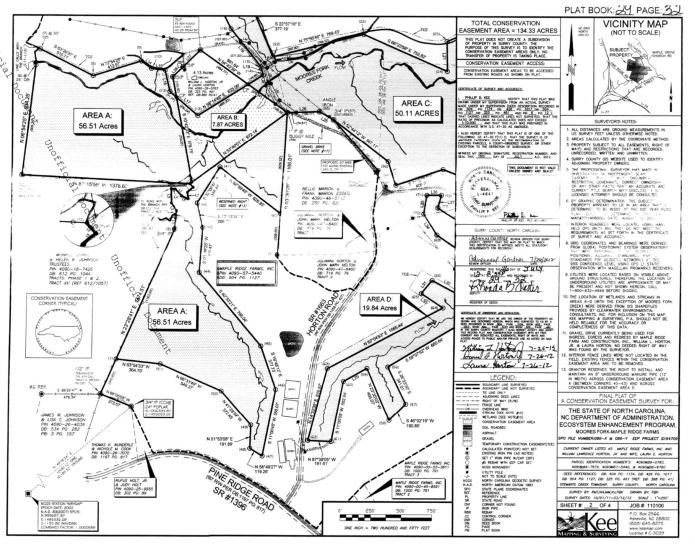
SHEET 4

COVER SHEET: MOORES FORK

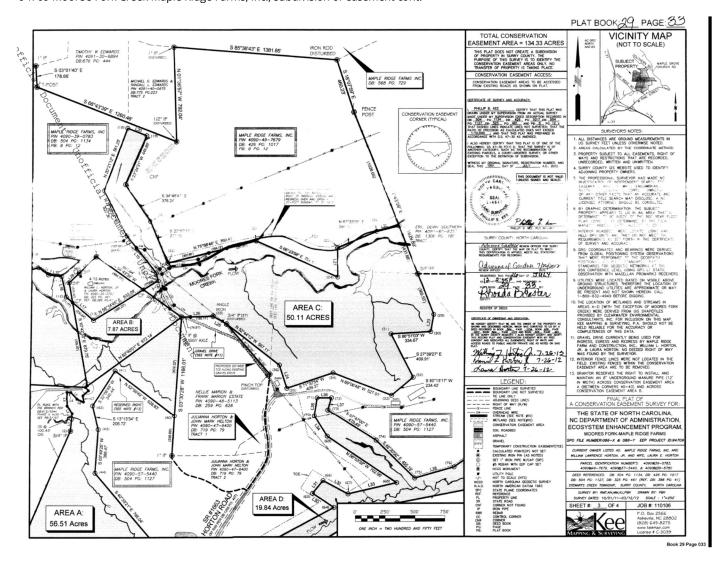
MAPLE RIDGE FARMS TOTAL CONSERVATION EASEMENT AREA = 134.33 ACRES

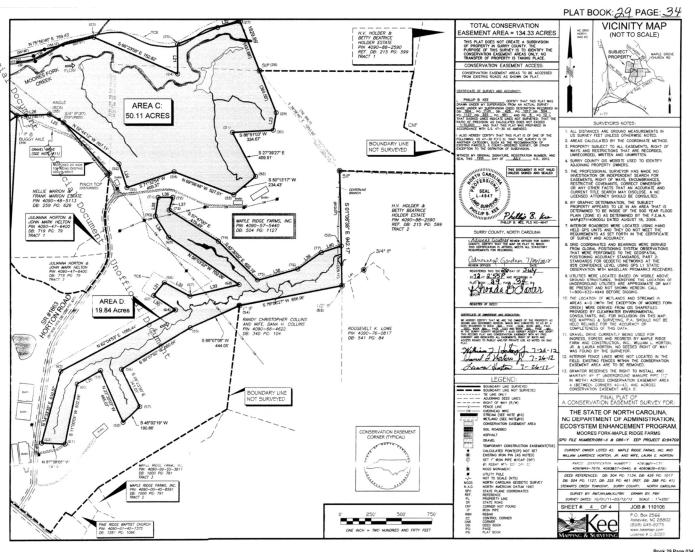
JOB #: 110106 P.O. Box 2566 Asheville, NC 2880 I (828) 645-8275 www.keemap.com License # C-3039

Book 29 Page 031



Book 29 Page 032





Book 29 Page 034

EXHIBIT BConservation Easement Area Outlined

