

# Land For Sale

#### ACREAGE:

226.09 Acres, m/l

**LOCATION:** 

### Linn County, IA



#### **Property** Key Features

- Located on the Southeast Side of Springville, Iowa
- 217.19 FSA/Eff. Crop Acres with an 89.70 CSR2
- Excellent Farmland in Prime Location on Hard-Surfaced Road

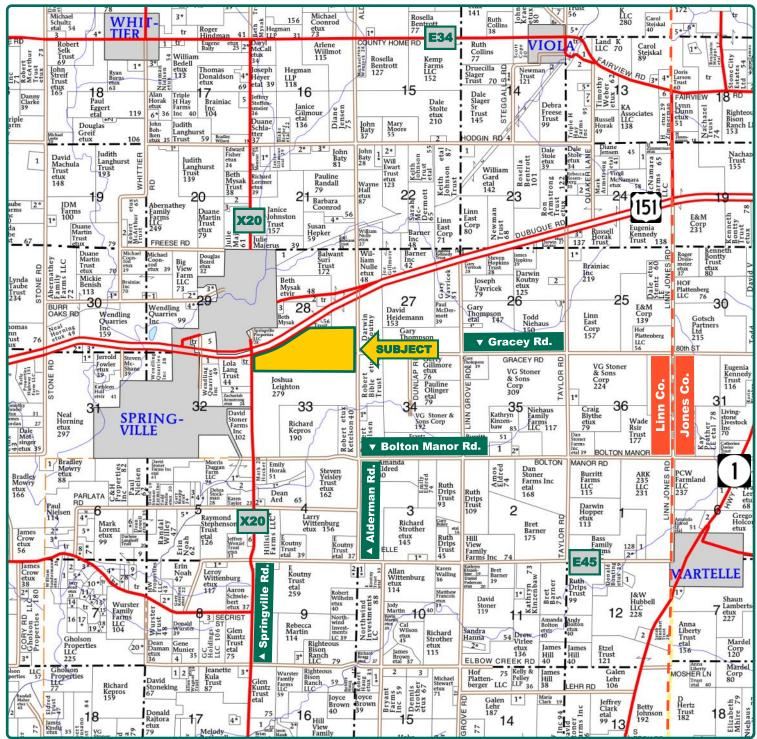
Troy Louwagie, ALC Licensed Broker in IA & IL 319-721-4068 TroyL@Hertz.ag **319-895-8858** 102 Palisades Road & Hwy. 1 Mount Vernon, IA 52314 **www.Hertz.ag** 

REID: 010-2580-01



### **Plat Map**

Brown Township, Linn County, IA



Map reproduced with permission of Farm & Home Publishers, Ltd.

Troy Louwagie, ALC Licensed Broker in IA & IL 319-721-4068 TroyL@Hertz.ag



## **Aerial Photo**

226.09 Acres, m/l



FSA/Eff. Crop Acres	s: 217.19
Corn Base Acres:	130.05
Bean Base Acres:	87.14
Soil Productivity:	39.70 CSR2

### Property Information 226.09 Acres, m/l

#### Location

From Springville - Intersection of Hwy 151 & Springville Rd.: The property is on the southeast side of the intersection.

#### **Legal Description**

Lot 2, Lensing First Addition to Linn County, Iowa and that part of the  $S\frac{1}{2}$  of the  $S\frac{1}{2}$  of Section 28 & the North 60 rods of the  $N\frac{1}{2}$  of the  $N\frac{1}{2}$  of Section 33, all in Township 84 North, Range 5, West of the 5th P.M., Linn County, Iowa. Updated abstract to govern.

#### **Price & Terms**

- \$4,126,142.50
- \$18,250/acre
- 10% down upon acceptance of offer; balance due in cash at closing.

#### Possession

Negotiable. Subject to 2023 lease.

#### **Real Estate Tax**

Taxes Payable 2023 - 2024: \$10,416.00 Net Taxable Acres: 226.09 Tax per Net Taxable Acre: \$46.07 Tax Parcel ID #s: 092837600200000, 092845100100000, 092847600100000, 093322600100000, 093320100100000, 093312600100000 & 093310100100000

#### **FSA Data**

Farm 6956, Tract 11334 FSA/Eff. Crop Acres: 217.19 Corn Base Acres: 130.05 Corn PLC Yield: 146 Bu. Bean Base Acres: 87.14 Bean PLC Yield: 48 Bu.

#### Soil Types/Productivity

Primary soils are Dinsdale, Klinger and Kenyon. CSR2 on the FSA/Eff. crop acres is 89.70. See soil map for detail.

#### **Land Description**

Topography is level to gently rolling.

#### Drainage

Drainage is natural.

#### Buildings/Improvements None.

#### Water & Well Information None.

#### **Land Preservation Area**

The Iowa Department of Transportation will be installing an overpass over Hwy 151 in the next 2-5 years. A portion of this farm is located in a land preservation area. See Land Preservation Map. Contact the listing agent for details.


#### Comments

This is a high-quality Linn County farm with an 89.70 CSR2. It is in a prime location on a hard-surfaced road at the intersection of Hwy 151 and Springville Rd.

Troy Louwagie, ALC Licensed Broker in IA & IL 319-721-4068 TroyL@Hertz.ag



### Soil Map 217.19 FSA/Eff. Crop Acres



The information gathered for this brochure is from sources deemed reliable, but cannot be guaranteed by Hertz Real Estate Services or its staff. All acres are considered more or less, unless otherwise stated. All property boundaries are approximate. Soil productivity ratings are based on the information currently available in the USDA/NRCS soil survey database. Those numbers are subject to change on an annual basis.

Troy Louwagie, ALC Licensed Broker in IA & IL 319-721-4068 TroyL@Hertz.ag







Troy Louwagie, ALC Licensed Broker in IA & IL 319-721-4068 TroyL@Hertz.ag



### Assessor's Map

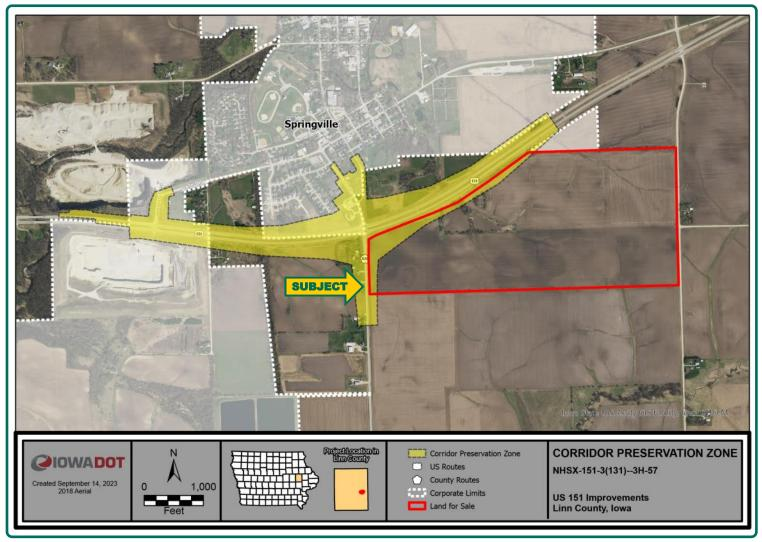
226.09 Acres, m/l



Troy Louwagie, ALC Licensed Broker in IA & IL 319-721-4068 TroyL@Hertz.ag



### Land Preservation Map



Map reproduced with permission of Iowa DOT.

Troy Louwagie, ALC Licensed Broker in IA & IL 319-721-4068 TroyL@Hertz.ag



### Property Photos





Troy Louwagie, ALC Licensed Broker in IA & IL 319-721-4068 TroyL@Hertz.ag