

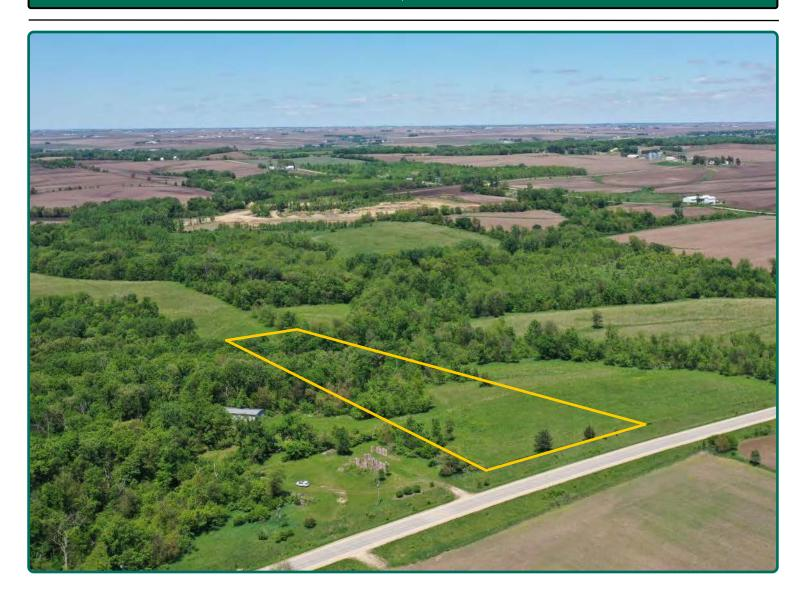
Lot For Sale

ACREAGE:

LOCATION:

6.02 Acres, m/l

Linn County, IA



Property Key Features

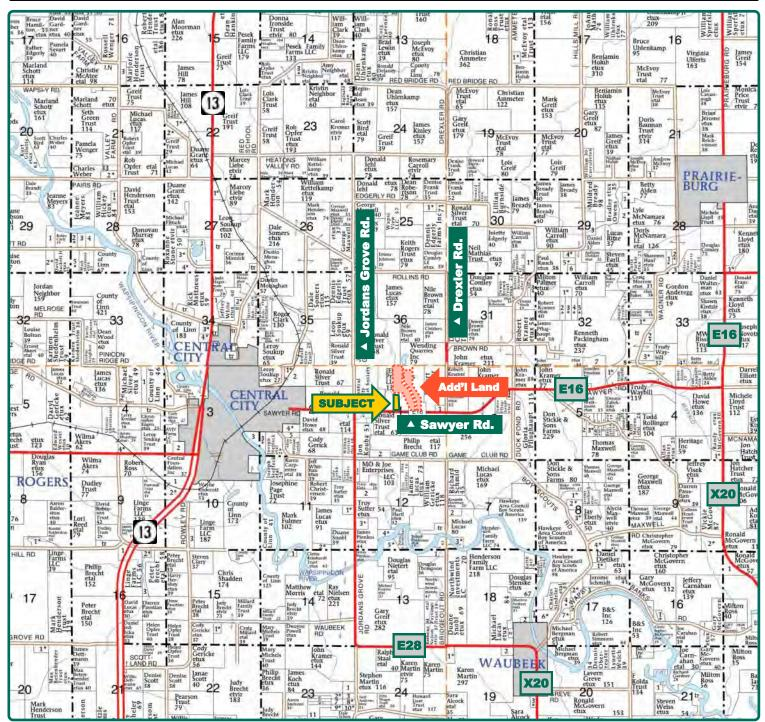
- Located East of Central City along a Hard-Surface Road
- Includes Mature Timber and Native CRP
- Attractive Building Site

Troy Louwagie, ALC Licensed Broker in IA & IL 319-721-4068 TroyL@Hertz.ag



Plat Map

Maine Township, Linn County, IA



Map reproduced with permission of Farm & Home Publishers, Ltd.



Aerial Photo

6.02 Acres, m/l



CRP Acres: 3.26* Soil Productivity: 16.01 CSR2

*Acres are estimated.

Property Information 6.02 Acres, m/l

Location

From Central City: 1½ miles east on Sawyer Road. The farm is located on the north side of the road.

Legal Description

Lot 2 of the Rolling Hill Farms First Addition to Linn County, Iowa, part of Parcel A, Amended Plat of Survey No. 2602, Section 1, Township 85 North, Range 6 West of the 5th P.M., Linn County, Iowa. Updated abstract to govern.

Price & Terms PRICE REDUCED!

- \$159,530.00 \$150,199.00
- 5% down upon acceptance of offer; balance due in cash at closing.

Possession

Negotiable.

Real Estate Tax

Taxes Payable 2022-2023: \$114.00* Net Taxable Acres: 6.02 Tax per Net Taxable Acre: \$18.94* Tax Parcel ID #: Part of 070115100100000

*Taxes estimated due to recent survey of property. Linn County Treasurer/Assessor will determine final tax figures.

FSA Data

Part of Farm Number 3797, Tract 9299 CRP Acres: 3.26*

*Acres are estimated pending reconstitution of farm by the Linn County FSA office.

CRP Contracts

There are 3.26 acres* enrolled in a CP-38E-25 contract that pays \$184.49/acre - or \$601.00 annually* - and expires September 30, 2030.

*Acres and payments estimated pending reconstitution of CRP contract.

Soil Types/Productivity

Primary soils are Chelsea, Emeline and Lamont. CSR2 on the estimated CRP acres is 16.01. Contact agent for soil map.

Survey

Property has recently been surveyed.

Land Description

Gently rolling.

Drainage

Natural.

Troy Louwagie, ALC Licensed Broker in IA & IL 319-721-4068 TroyL@Hertz.ag 319-895-8858

102 Palisades Road & Hwy. 1 Mount Vernon, IA 52314 www.Hertz.ag



FSA Map

3.26 Est. CRP Acres



Buildings/Improvements

None.

Water & Well Information

None.

Comments

This is an attractive building site located east of Central City along a hard-surface road. Includes a mixture of timber and native CRP.

Additional Land for Sale

Seller has two additional tracts of land for sale located east of this property. See Additional Land Aerial Photo.

The information gathered for this brochure is from sources deemed reliable, but cannot be guaranteed by Hertz Real Estate Services or its staff. All acres are considered more or less, unless otherwise stated. All property boundaries are approximate. Soil productivity ratings are based on the information currently available in the USDA/NRCS soil survey database. Those numbers are subject to change on an annual basis.

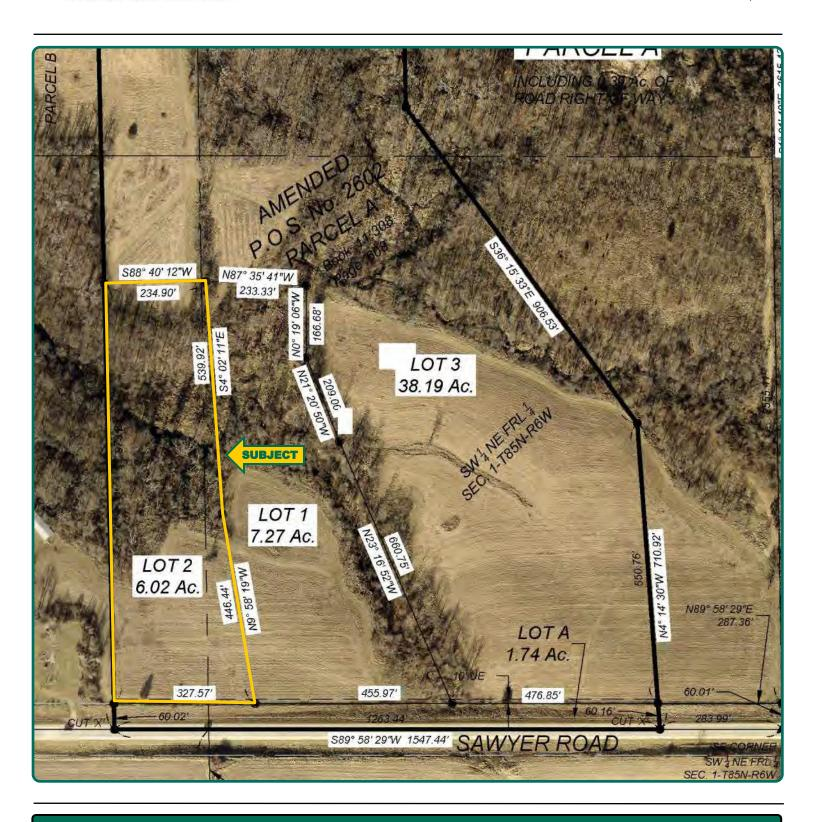
Troy Louwagie, ALC Licensed Broker in IA & IL 319-721-4068 TroyL@Hertz.ag 319-895-8858

102 Palisades Road & Hwy. 1 Mount Vernon, IA 52314 www.Hertz.ag



Plat of Survey Map

6.02 Acres, m/l



Troy Louwagie, ALC Licensed Broker in IA & IL 319-721-4068 TroyL@Hertz.ag



Property Photos





Troy Louwagie, ALC Licensed Broker in IA & IL 319-721-4068 TroyL@Hertz.ag



Property Photos

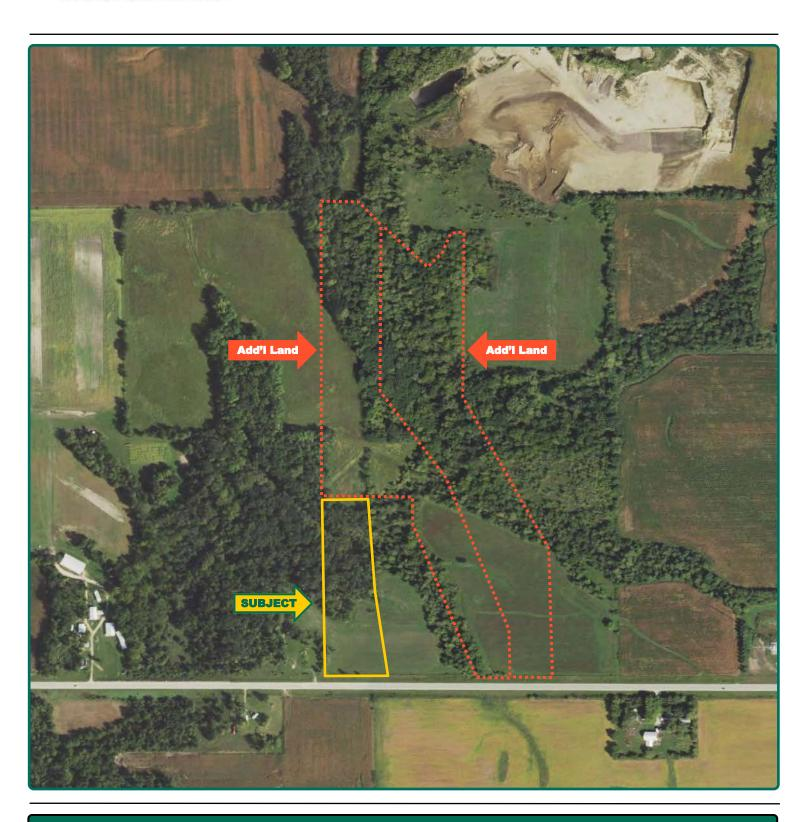




Troy Louwagie, ALC Licensed Broker in IA & IL 319-721-4068 TroyL@Hertz.ag



Additional Land Aerial Photo



Troy Louwagie, ALC Licensed Broker in IA & IL 319-721-4068 TroyL@Hertz.ag