

Land For Sale

ACREAGE:

79.00 Acres, m/l

LOCATION:

Johnson County, IA

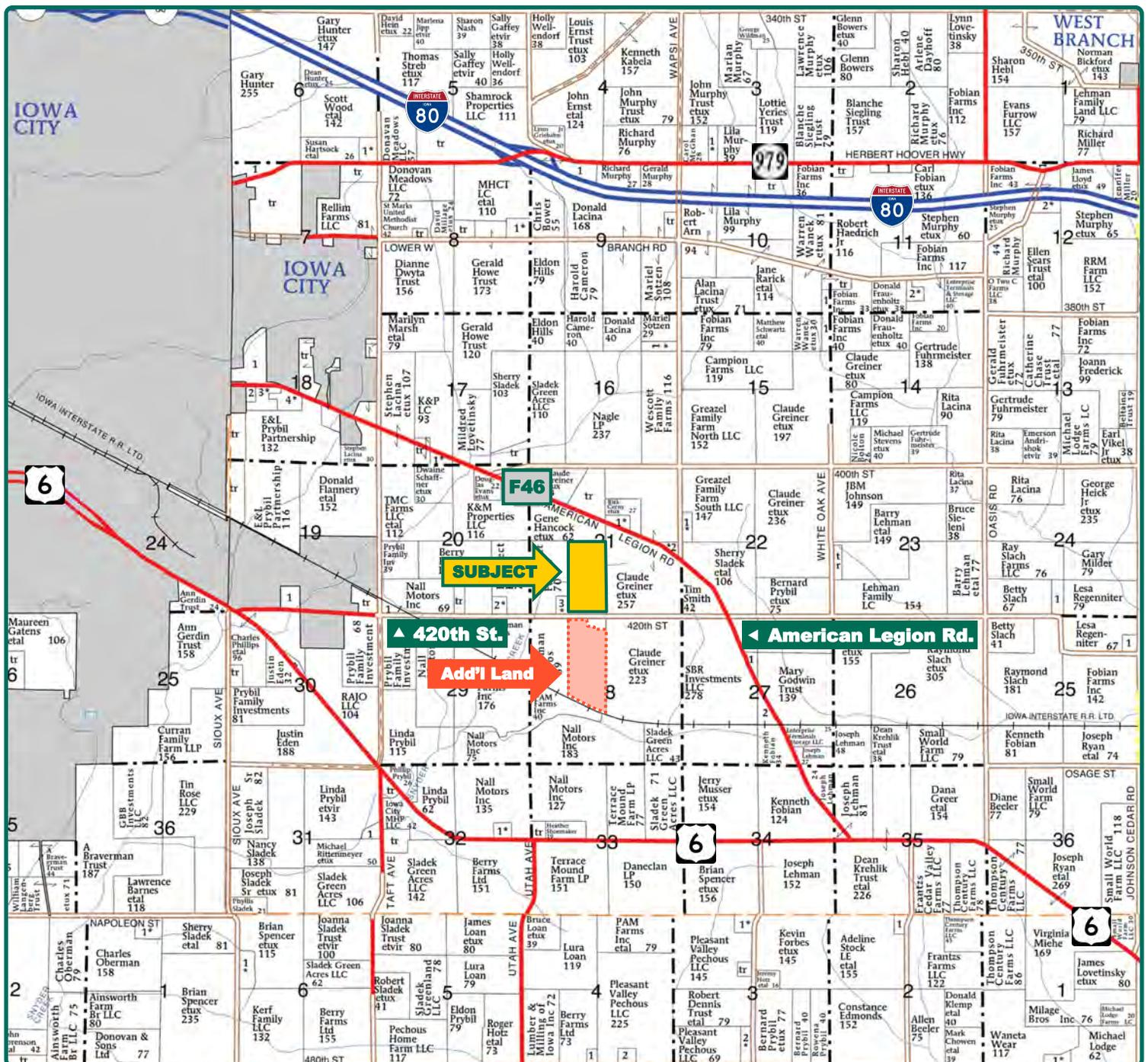


Property Key Features

- Located 1½ Miles East of Iowa City
- 78.26 FSA/Eff. Crop Acres with an 80.73 CSR2
- Highly Productive Johnson County Farm

Troy Louwagie, ALC
Licensed Broker in IA & IL
319-721-4068
TroyL@Hertz.ag

319-895-8858
102 Palisades Road & Hwy. 1
Mount Vernon, IA 52314
www.Hertz.ag



Map reproduced with permission of Farm & Home Publishers, Ltd.

Troy Louwagie, ALC
Licensed Broker in IA & IL
319-721-4068
TroyL@Hertz.ag

319-895-8858
102 Palisades Road & Hwy. 1
Mount Vernon, IA 52314
www.Hertz.ag



FSA/Eff. Crop Acres: 78.26
Cert. Grass Acres: 7.76
Corn Base Acres: 35.79*
Bean Base Acres: 33.37*
Soil Productivity: 80.73 CSR2

**Acres are estimated.*

Property Information

79.00 Acres, m/l

Location

From Iowa City—Intersection of Hwy 6 and 420th St.: 2¼ miles east on 420th St. The property is located on the north side of the road.

Legal Description

The E½ of the SW¼ of Section 21, Township 79 North, Range 5 West of the 5th P.M., Johnson County, Iowa.

Price & Terms

- \$1,181,050.00
- \$14,950/acre
- 10% down upon acceptance of offer; balance due in cash at closing.

Possession

Negotiable.

Real Estate Tax

Taxes Payable 2021 - 2022: \$2,484.00
 Net Taxable Acres: 79.00
 Tax per Net Taxable Acre: \$31.44
 Tax Parcel ID #s: 0921301001 and 0921376001

FSA Data

Part of Farm Number 2530, Tract 2285
 FSA/Eff. Crop Acres: 78.26
 Cert. Grass Acres: 7.76
 Corn Base Acres: 35.79*
 Corn PLC Yield: 136 Bu.
 Bean Base Acres: 33.37*
 Bean PLC Yield: 46 Bu.

**Acres are estimated pending reconstitution of farm by the Johnson County FSA office.*

Soil Types/Productivity

Primary soils are Tama, Downs and Coloe. CSR2 on the FSA/Eff. crop acres is an 80.73. See soil map for detail.

Land Description

Gently rolling.

Drainage

Natural with some tile.

Buildings/Improvements

Older storage building.

Water & Well Information

None.

Comments

This is a highly productive Johnson County farm with an 80.73 CSR2. It is ideally located just east of Iowa City.

Troy Louwagie, ALC

Licensed Broker in IA & IL

319-721-4068

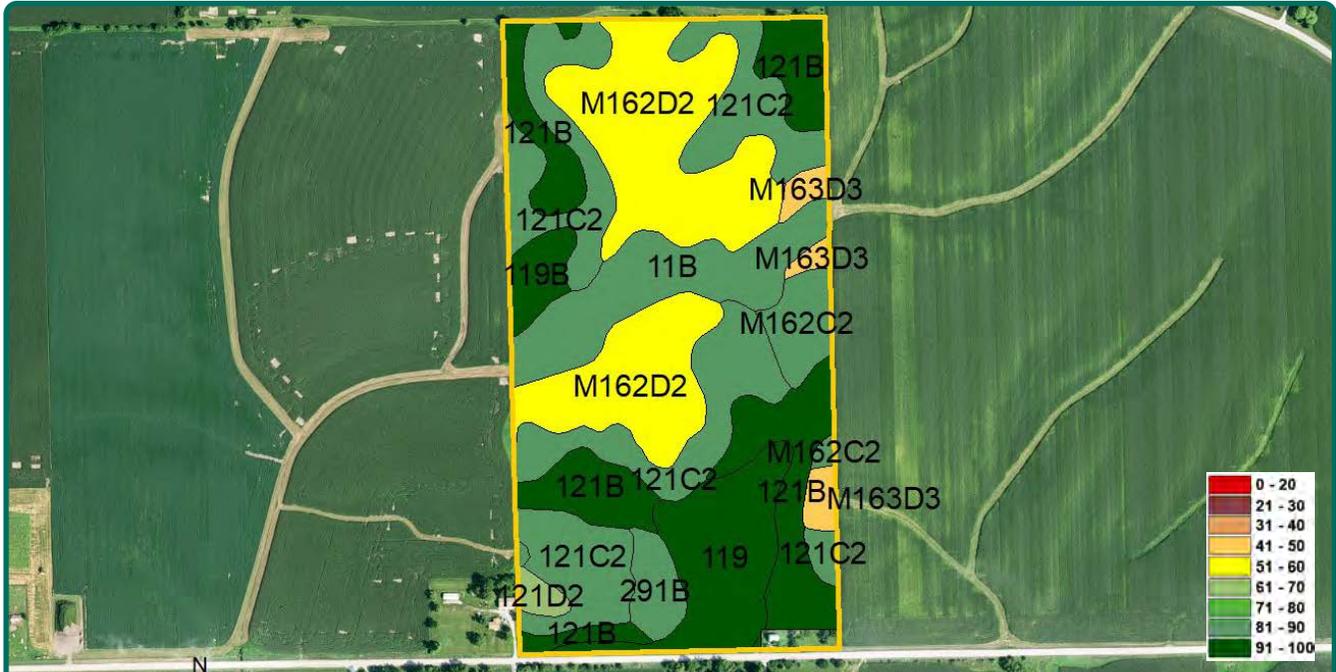
TroyL@Hertz.ag

319-895-8858

102 Palisades Road & Hwy. 1

Mount Vernon, IA 52314

www.Hertz.ag



| Measured Tillable Acres | | 78.26 | | Avg. CSR2 | | 80.73 | |
|-------------------------|--|-------|------------------|---------------|-------|-------|--|
| Soil Label | Soil Name | CSR2 | Percent of Field | Non_Irr Class | Acres | | |
| 121C2 | Tama silt loam, 5 to 9 percent slopes, eroded | 87 | 26.2% | IIIe | 20.50 | | |
| M162D2 | Downs silt loam, till plain, 9 to 14 percent slopes, eroded | 57 | 25.2% | IVe | 19.72 | | |
| 121B | Tama silt loam, 2 to 5 percent slopes | 95 | 17.9% | Ile | 14.03 | | |
| 11B | Colo-Ely complex, 0 to 5 percent slopes | 86 | 10.2% | IIw | 7.97 | | |
| 119 | Muscatine silt loam, 0 to 2 percent slopes | 100 | 9.6% | Iw | 7.48 | | |
| M162C2 | Downs silt loam, till plain, 5 to 9 percent slopes, eroded | 82 | 3.2% | IIIe | 2.51 | | |
| 119B | Muscatine silty clay loam, 2 to 5 percent slopes | 95 | 2.3% | Ile | 1.81 | | |
| 291B | Atterberry silt loam, 2 to 5 percent slopes | 85 | 2.3% | Ile | 1.80 | | |
| M163D3 | Fayette silty clay loam, till plain, 9 to 14 percent slopes, sev. eroded | 41 | 2.2% | IVe | 1.76 | | |
| 121D2 | Tama silt loam, 9 to 14 percent slopes, eroded | 61 | 0.9% | IIIe | 0.68 | | |

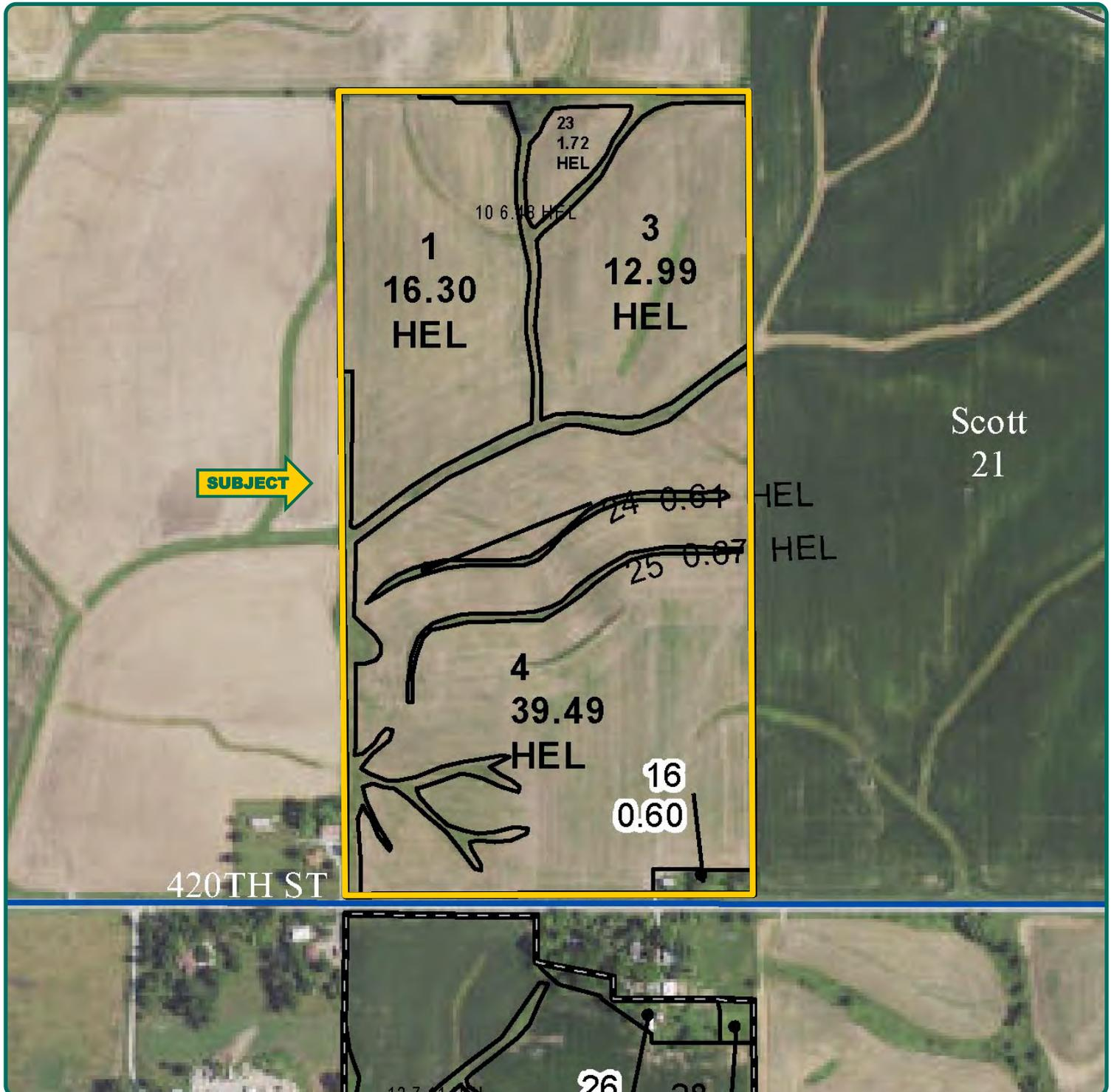
Additional Land for Sale

Seller has an additional tract of land for sale located south of this property. See Additional Land Aerial Photo.

The information gathered for this brochure is from sources deemed reliable, but cannot be guaranteed by Hertz Real Estate Services or its staff. All acres are considered more or less, unless otherwise stated. All property boundaries are approximate. Soil productivity ratings are based on the information currently available in the USDA/NRCS soil survey database. Those numbers are subject to change on an annual basis.

Troy Louwagie, ALC
Licensed Broker in IA & IL
319-721-4068
TroyL@Hertz.ag

319-895-8858
102 Palisades Road & Hwy. 1
Mount Vernon, IA 52314
www.Hertz.ag



Troy Louwagie, ALC
Licensed Broker in IA & IL
319-721-4068
TroyL@Hertz.ag

319-895-8858
102 Palisades Road & Hwy. 1
Mount Vernon, IA 52314
www.Hertz.ag



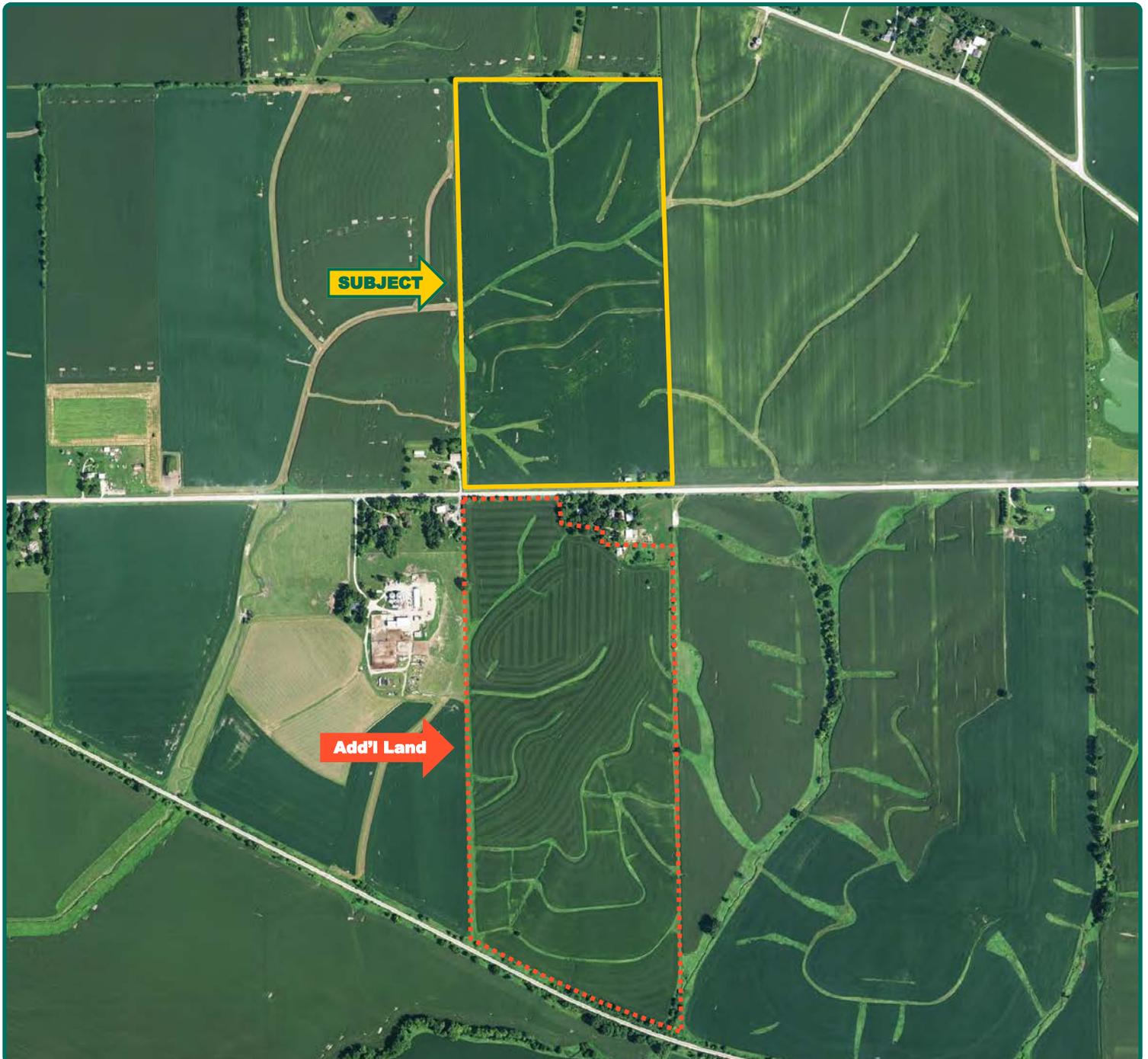
Troy Louwagie, ALC
Licensed Broker in IA & IL
319-721-4068
TroyL@Hertz.ag

319-895-8858
102 Palisades Road & Hwy. 1
Mount Vernon, IA 52314
www.Hertz.ag



Troy Louwagie, ALC
Licensed Broker in IA & IL
319-721-4068
TroyL@Hertz.ag

319-895-8858
102 Palisades Road & Hwy. 1
Mount Vernon, IA 52314
www.Hertz.ag



Troy Louwagie, ALC
Licensed Broker in IA & IL
319-721-4068
TroyL@Hertz.ag

319-895-8858
102 Palisades Road & Hwy. 1
Mount Vernon, IA 52314
www.Hertz.ag