

Land For Sale

ACREAGE:

LOCATION:

43.13 Acres, m/l

Story County, IA



Property Key Features

- Three Miles Southwest of Gilbert and Three Miles Northwest of Ames
- Hard-Surfaced Roads on the North and West Sides of the Property
- Great Potential for Future Development

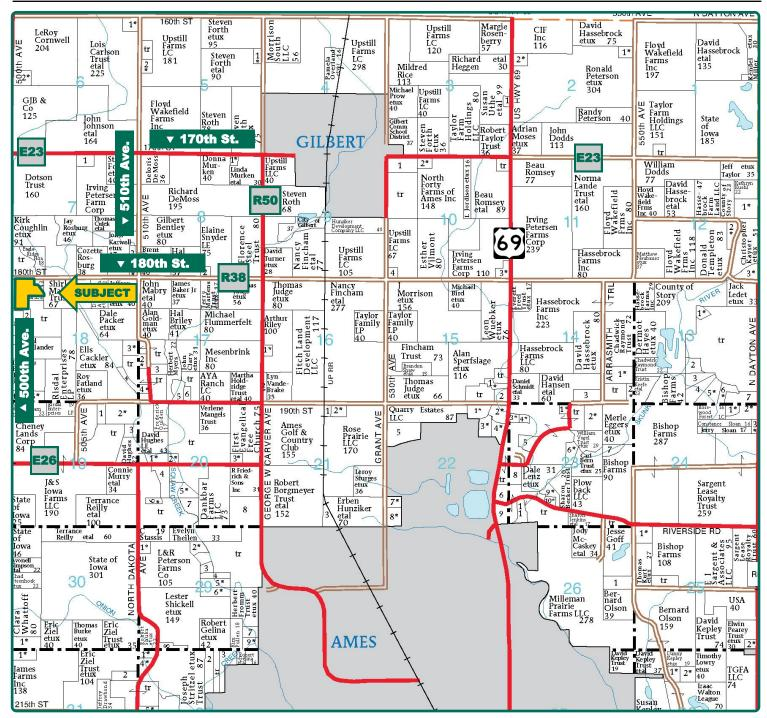
Kyle Hansen, ALC Licensed in IA & MO KyleH@Hertz.ag **515-382-1500** 415 S.11th St./ PO Box 500 Nevada, IA 50201-0500 **www.Hertz.ag** Elliott Siefert Licensed in IA ElliottS@Hertz.ag

REID: 000-3538-01



Plat Map

Franklin Township, Story County, IA



Map reproduced with permission of Farm & Home Publishers, Ltd.

Kyle Hansen, ALC Licensed in IA & MO KyleH@Hertz.ag **515-382-1500** 415 S.11th St./ PO Box 500 Nevada, IA 50201-0500 **www.Hertz.ag**



Aerial Photo

43.13 Acres



FSA/Eff. Crop Acro	es: 39.53
Corn Base Acres:	17.50
Bean Base Acres:	15.80
Soil Productivity:	85.70 CSR2

Property Information 43.13 Acres, m/l

Location

From Gilbert: Go west on 170th St./E23 for 2 miles, then south on 500th Ave./R38 for 1 mile. The property is on the southeast corner of 500th Ave./R38 and 180th St.

Legal Description

W¹/₂ NW¹/₄ except acreage sites, Section 18, Township 84 North, Range 24 West of the 5th P.M. (Franklin Township)

Price & Terms Price Reduced

- \$797,905 \$646,950
- <u>\$18,500/acre</u> \$15,000/acre
- 10% down upon acceptance of offer; balance due in cash at closing

Possession As agreed upon

Real Estate Tax

Taxes Payable 2020 - 2021: \$1,348 Net Taxable Acres: 39.92 Tax per Net Taxable Acre: \$33.77

FSA Data

Farm Number 4886, Tract 328 FSA/Eff. Crop Acres: 39.53 Corn Base Acres: 17.50 Corn PLC Yield: 158 Bu. Bean Base Acres: 15.80 Bean PLC Yield: 41 Bu.

Soil Types/Productivity

Primary soils are Clarion, Webster and Lester. CSR2 on the FSA/Eff. crop acres is 85.70. See soil map for detail. Land Description Level to moderately sloping

Buildings/Improvements None

Drainage Natural, no maps available.

Water & Well Information

Xenia water mains run west of R38 and south of 180th St.

Lease

Lease in place for 2020 crop year. Please contact Agent for details.

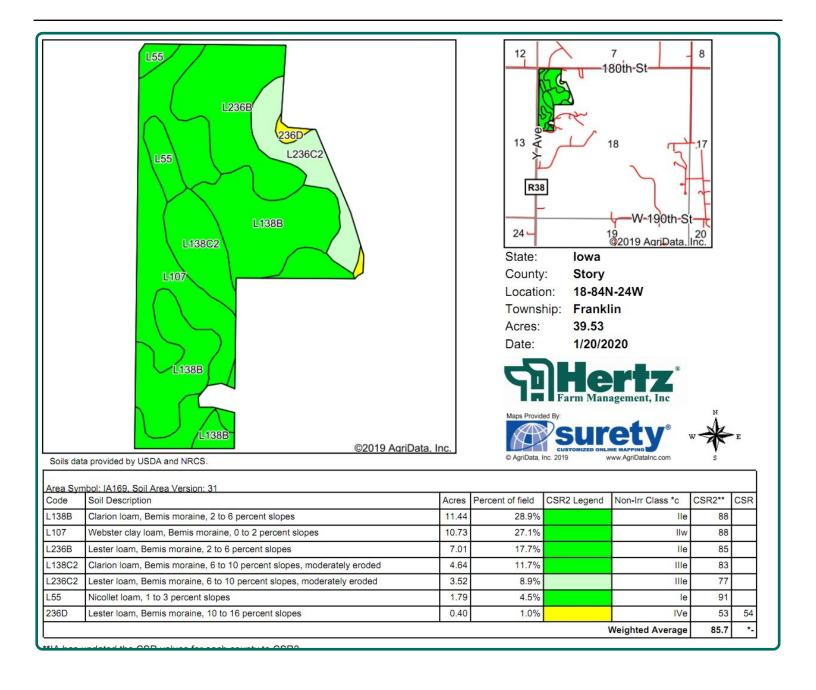
Comments

Rural subdivisions in immediate area. Future development potential.

Kyle Hansen, ALC Licensed in IA & MO KyleH@Hertz.ag **515-382-1500** 415 S.11th St./ PO Box 500 Nevada, IA 50201-0500 **www.Hertz.ag**



Soil Map 39.53 FSA/Eff. Crop Acres



Kyle Hansen, ALC Licensed in IA & MO KyleH@Hertz.ag **515-382-1500** 415 S.11th St./ PO Box 500 Nevada, IA 50201-0500 **www.Hertz.ag**



Property Photos

Southeast Looking Northwest

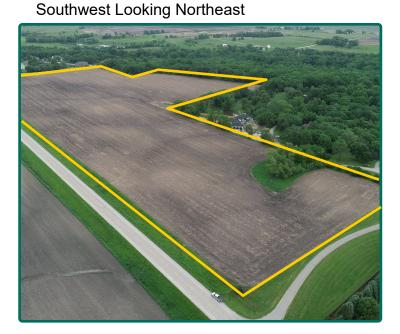


Northwest Looking Southeast



Northeast Looking Southwest





Kyle Hansen, ALC Licensed in IA & MO KyleH@Hertz.ag

515-382-1500 415 S.11th St./ PO Box 500 Nevada, IA 50201-0500 **www.Hertz.ag**



Make the Most of Your Farmland Investment

- Real Estate Sales and Auctions
- Professional Buyer Representation
- Professional Farm Management
- Certified Farm Appraisals

Kyle Hansen, ALC Licensed in IA & MO KyleH@Hertz.ag **515-382-1500** 415 S.11th St./ PO Box 500 Nevada, IA 50201-0500 **www.Hertz.ag**