# **ONLINE REAL ESTATE AUCTION Prime 27.47± Acre Development Site** SE Quadrant of Florida's Turnpike and Martin Highway (SR714)

Palm City, Florida 34990



Exclusively Presented By:





## Online Auction: March 4-6, 2019

Fisher Auction Company and SLC Commercial are pleased to present via Online Auction a 27.47± Acre Prime Industrial / Commercial Development Site at a Turnpike Interchange with access from I-95 in Palm City. Florida



### Table of Contents

Executive Summary	3
Conceptual Plan / Survey	6
Area Overview / Maps	9
Photographs	14

Lead Broker: Jeffrey D. Chamberlin 772.220.4096 <u>chamberlin@slccommercial.com</u>

Real Estate Auction Consultant: Francis D. Santos 954.931.0644 <u>francis@fisherauction.com</u>

### DISCLAIMER AND CONFIDENTIALITY

THIS AUCTION PROPERTY PACKAGE HAS BEEN PREPARED SOLELY FOR INFORMATION PURPOSES TO ASSIST A POTENTIAL BIDDER IN DETERMINING WHETHER IT WISHES TO PROCEED WITH AN IN-DEPTH INVESTIGATION OF THE PROPERTY. THE SELLER AND ITS AGENTS, FISHER AUCTION COMPANY AND SLC COMMERCIAL, SPECIFICALLY DISCLAIM ANY REPRESENTATION OR WARRANTY, EXPRESS OR IMPLIED, AS TO THE ACCURACY OR COMPLETENESS OF THIS PROPERTY INFORMATION PACKAGE OR OF ANY OF ITS CONTENTS. ALL FINANCIAL INFORMATION IS PROVIDED FOR GENERAL REFERENCE PURPOSES ONLY. THE PROPERTY IS BEING SOLD IN "AS IS," "WHERE IS" CONDITION AS OF THE DATE OF THE CLOSING THEREON. THE SELLER WILL MAKE NO AGREEMENT TO ALTER. REPAIR OR IMPROVE THE PROPERTY. THE SELLER, ITS AGENTS, FISHER AUCTION COMPANY AND SLC COMMERCIAL DISCLAIM ANY WARRANTY, GUARANTY OR REPRESENTATION, ORAL OR WRITTEN, PAST OR PRESENT, EXPRESS OR IMPLIED CONCERNING THE PROPERTY DISCUSSED IN THIS PROPERTY INFORMATION PACKAGE. THE SELLER. ITS AGENTS.FISHER AUCTION COMPANY AND SLC COMMERCIAL HAVE ONLY LIMITED KNOWLEDGE OF THE CONDITION OF THE PROPERTY. THE PURCHASE OF THE PROPERTY WILL BE BASED SOLELY ON A BUYER'S OWN INDEPENDENT INVESTIGATION AND FINDINGS AND NOT IN RELIANCE ON ANY INFORMATION PROVIDED BY THE SELLER. ITS AGENTS, FISHER AUCTION COMPANY AND SLC COMMERCIAL.

## EXECUTIVE SUMMARY

HIGHMEADONSAVE

MARTINEEDWAY

95

# SUBJECT 27.47 +/- ACRES

LORIDA



### **OVERVIEW**

Fisher Auction Company and SLC Commercial are pleased to present via Online Auction a 27.47± Acre Prime Industrial / Commercial Development Site at a Turnpike Interchange in Palm City, Florida.

### **Property Highlights**

- Large 27.47± Acre Site suitable for Industrial or Commercial Development opportunities
- Prime Location at Florida's Turnpike and Martin Highway (SR 714) with easy access to I-95 and Stuart
- Frontage includes 664± Feet along Martin Highway (SR 714) and 662± Feet along High Meadows Avenue
- Adjacent to Florida Turnpike Interchange on West Side of property
- > Located on Major Corridor with Industrial, Commercial, Retail and Residential Development
- > Water and Sewer available to site from Martin County Utilities
- > Zoned LI- Limited Industrial with permitted uses that include Industrial, Commercial and Retail

Disclaimer; the information above has been obtained from sources deemed reliable. While we do not doubt the accuracy, we have not verified it and make no guarantee, warranty or representation about it. Any projections, opinions, assumptions or estimates used are for example only and do not present the current or future performance of the property. It is your responsibility to independently verify the accuracy and completeness of the information.

# EXECUTIVE SUMMARY

#### **PROPERTY DETAILS**

#### Address: 3420 SW Martin Highway, Palm City, Florida 34990

Size: 27.47 ± Acres / 1,196,593 ± Square Feet

Access: Access will be from SW Martin Highway (SR 714) and potentially SW High Meadows Avenue as well

**Zoning**: LI- Limited Industrial

Uses: Industrial, Retail, Commercial

Utilities: Water & Sewer available from Martin County Utilities

**2018 Taxes**: \$21,924.03 **Folios**: 24-38-40-000-007-00000.10000 24-38-40-000-011-00000.30000 24-38-40-000-010-00000.50000

Flood Zone: Zone AE- Per Martin County Flood Zone Map

**Directions**: From Florida's Turnpike exit # 133 – SW Martin Highway (SR 714) East to address. I-95 from North exit # 110 – SW Martin Highway (SR 714) East to address. I-95 from South exit # 102 – High Meadow Avenue North to address.

#### Note: Site contains certain on-site wetlands

Disclaimer; the information above has been obtained from sources deemed reliable. While we do not doubt the accuracy, we have not verified it and make no guarantee, warranty or representation about it. Any projections, opinions, assumptions or estimates used are for example only and do not present the current or future performance of the property. It is your responsibility to independently verify the accuracy and completeness of the information.

#### Fisher Auction Company

### **AUCTION DETAILS**

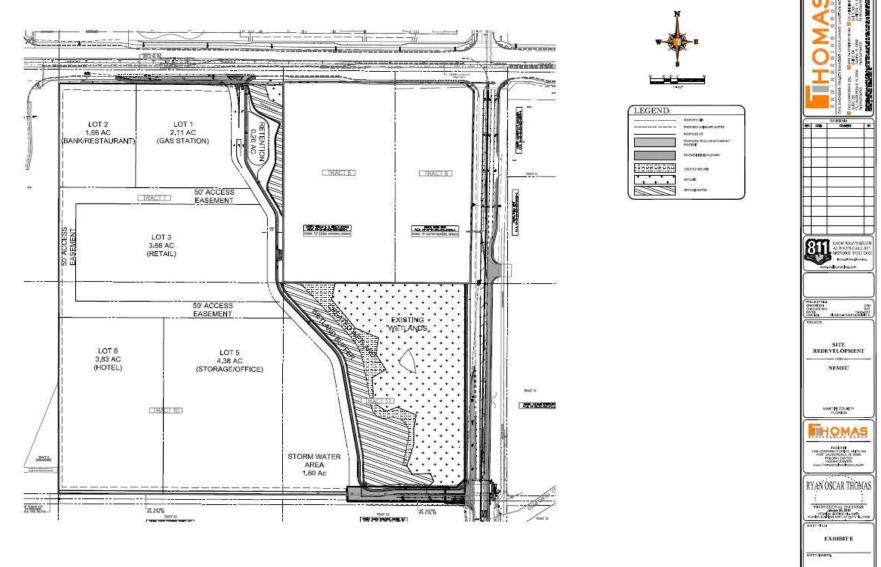
Auction Method:	Minimum Bid: \$2,750,000.00 plus a10% Buyer's Premium
	Recently Appraised at \$6,000,000.00
Auction Begins: Auction Ends:	Monday, March 4, 2019 @ 12:00 Noon ET Wednesday, March 6, 2019 @ 1:00 PM ET
Auction Location:	Online. Visit fisherauction.com for Online Bidding Registration
Qualifying Bidder Requirements:	Bidders must provide Proof of Funds in the amount of their anticipated maximum bid or higher
Broker Participation:	2% of the Final Bid Price. Call 800.331.6620 or visit www.fisherauction.com for the Mandatory Real Estate Buyer Broker Participation Registration Form

## CONCEPTUAL PLAN / SURVEY

# SUBJECT 27.47 +/- ACRES

930 11 A

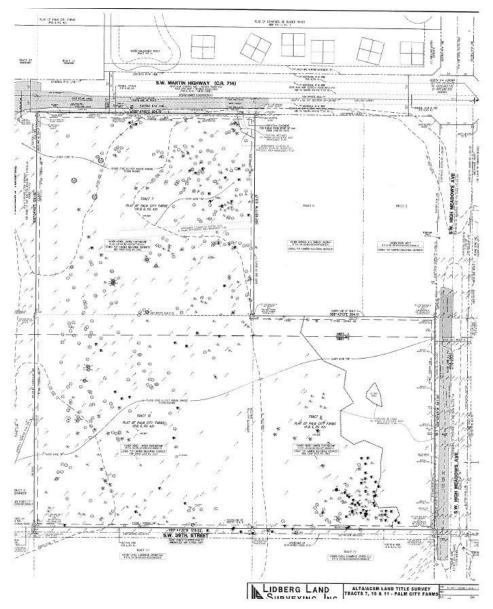
## **CONCEPTUAL PLAN**



Disclaimer; the information above has been obtained from sources deemed reliable. While we do not doubt the accuracy, we have not verified it and make no guarantee, warranty or representation about it. Any projections, opinions, assumptions or estimates used are for example only and do not present the current or future performance of the property. It is your responsibility to independently verify the accuracy and completeness of the information.

Fisherauction.com

### **SURVEY**



Disclaimer; the information above has been obtained from sources deemed reliable. While we do not doubt the accuracy, we have not verified it and make no guarantee, warranty or representation about it. Any projections, opinions, assumptions or estimates used are for example only and do not present the current or future performance of the property. It is your responsibility to independently verify the accuracy and completeness of the information. Fisherauction.com

## AREA OVERVIEW / MAPS

1ARTIN HWY

FLORIDA'S TURNPIKI

95

# SUBJECT 27.47 +/- ACRES

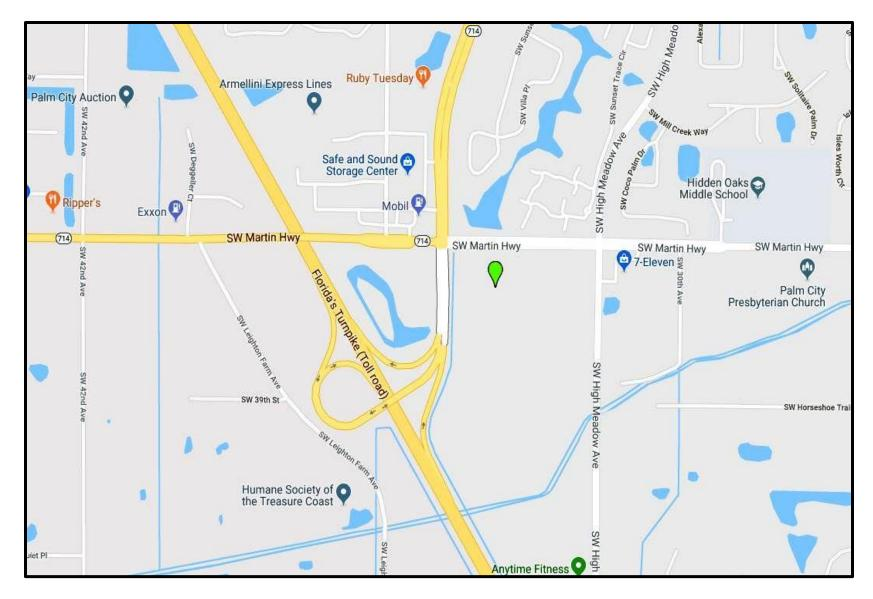
95

### **AREA OVERVIEW**

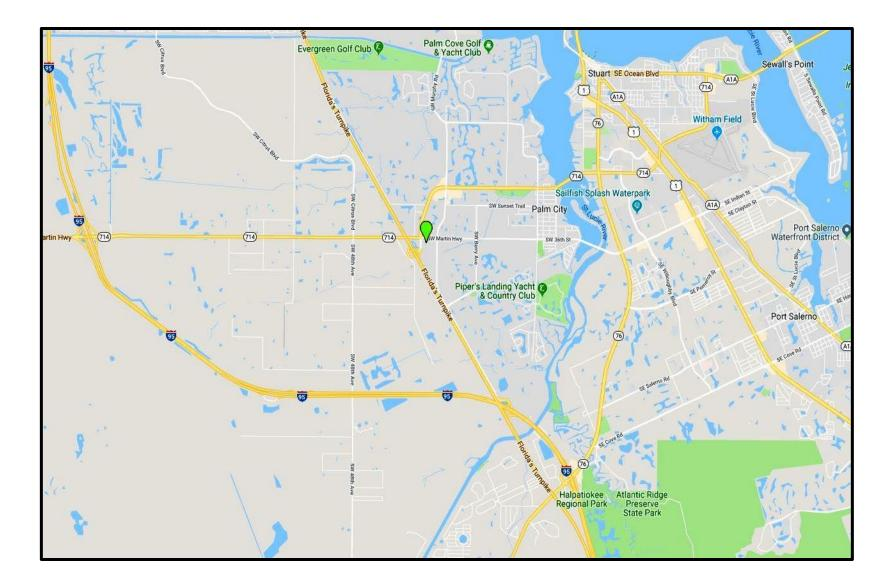


Disclaimer; the information above has been obtained from sources deemed reliable. While we do not doubt the accuracy, we have not verified it and make no guarantee, warranty or representation about it. Any projections, opinions, assumptions or estimates used are for example only and do not present the current or future performance of the property. It is your responsibility to independently verify the accuracy and completeness of the information.

### **LOCATION MAPS**

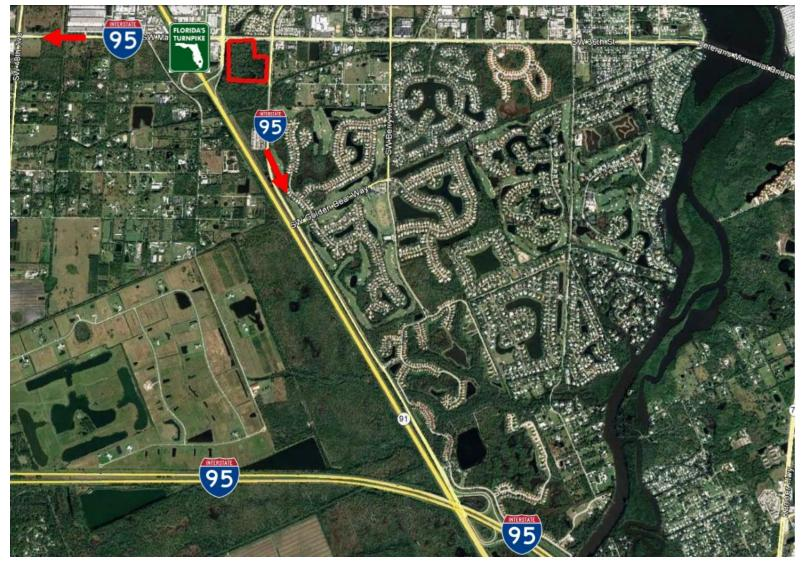


## **LOCATION MAPS**



## **LOCATION MAPS**

Major highway access



SUBJECT 27.47 +/- ACRES

RENE

HIGHNEND


95

# AERIAL PHOTOGRAPHS









Fisherauction.com



### High Meadows Ave



Turnpike Exchange



### Martin HWY West



### Martin HWY East



Fisherauction.com

## For additional information:

Francis D. Santos 754.220.4116 francis@fisherauction.com



Jeffrey D. Chamberlin 772.220.4096 chamberlin@slccommercial.com

