

Add Listings(/add-properties) Saved

Contact Information



DALEVILLE AL 36322

APN: 26 13 06 23 2 000 011.000

4,533 SF

Location Details

APN 26 13 06 23 2 000 28 BOOK 011.000 US CENSUS COUNTY DALEVILLE 31.307612 LATITUDE SUBDIVISION LONGITUDE -85.715303 01045 FIPS CODE PARCEL ADDRESS DALE NUMBER OF ADDRESSES 0 COUNTY PAGE 355 **SOUTH** NEIGHBORHOOD ADDRESS SOURCE county,census_places


Lot Details

| CALCULATED PARCEL SQ | 39,346 | CENSUS 2010 TRACT | 01045021102 |
|------------------------|---------|-------------------|-----------------|
| CALCULATED ACRES 0.902 | 0.00288 | CENSUS 2010 BLOCK | 010450211022014 |
| | 0.90288 | CENSUS 2010 | 010450211022 |

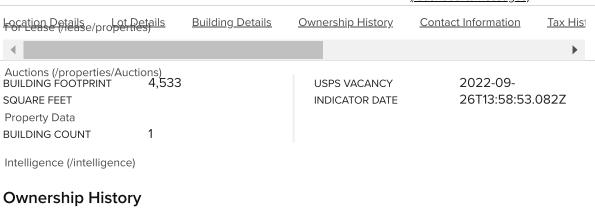












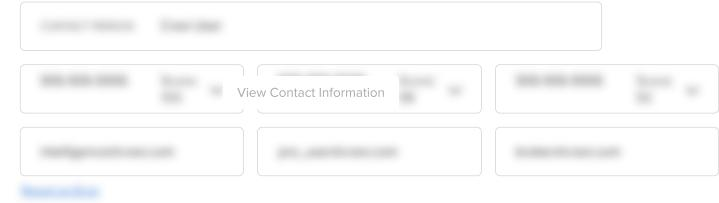
Ownership History

| C/O THOMSON REL | JTERS | Fewer Details ^ | |
|-----------------|--------------------------------|-----------------|--|
| MAILING ADDRESS | P O BOX 2609 CARLSBAD CA 92018 | | |

Contact Information

These phone numbers and email addresses are checked against the litigator and TCPA lists.

You have 217 credits remaining this month, the cycle will renew on 08/31/2023



Tax History

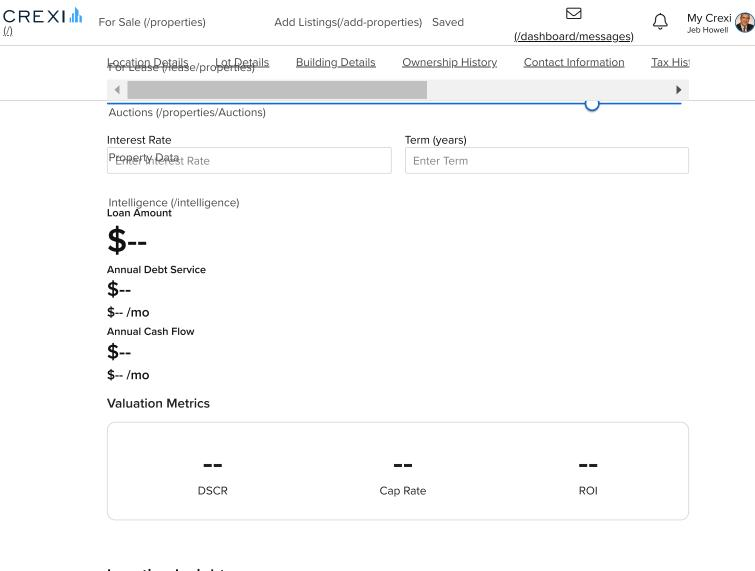
| 2021 | \$3,825.66 | | Fewer Details ^ |
|-------------------|--------------------|--------------------|-----------------|
| PARCEL VALUE TYPE | APPRAISED VALUE | LAND VALUE | \$75,000 |
| IMPROVEMENT VALUE | \$463,240 | TOTAL PARCEL VALUE | \$538,240 |

Valuation Calculator

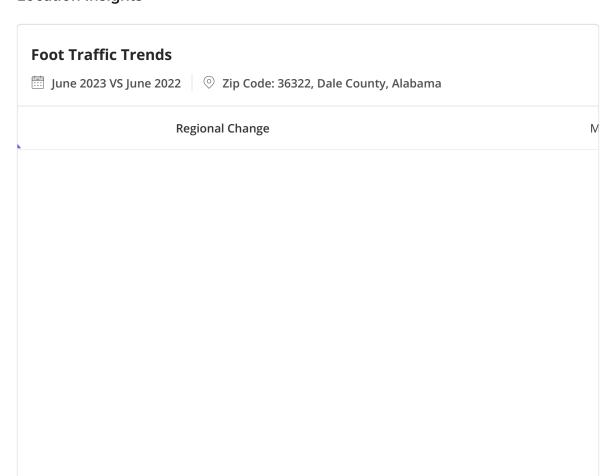
Purchase Price

Entor Purchaso Prico

Net Operating Income



Location Insights



Location Details For Lease (Hease/properties)

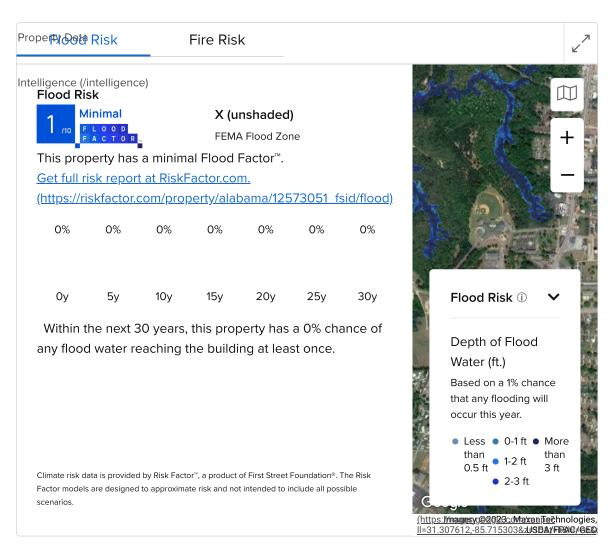
Building Details

Ownership History

Contact Information

Tax Hist





Additional Details

| PLSS TOWNSHIP | 004N | TAX DISTRICT | 05 - Daleville, Exempt:0 |
|---------------|------------------------------|---------------------------|------------------------------|
| PLSS SECTION | Section 23 | | |
| PLSS RANGE | 023E | PARCELNUMBER FORMATTED | 26 13 06 23 2 000 011.000 |
| PARCEL NUMBER | 26 13 06 23 2 000 011.000 | ACCOUNT PIN | 641 : 8233 : 23-04N- 23E |
| DEED ACRES | 0.00ac | DEED DATE | 1968-04-04 |
| | | APN | 13062320000110000 |



For Sale (/properties)

Add Listings(/add-properties) Saved



(/dashboard/messages)

My Crexi Jeb Howell

Location Details For Lease (rease/properties)

Building Details

Ownership History

Contact Information

Tax Hist

•

Auctions (/properties/Auctions)
Do not sell or share my personal information (https://crexi.bigidprivacy.cloud/consumer/#/o2TCsG9LJ7)

Property Data

© 2023 Commercial Real Estate Exchange, Inc. All Rights Reserved.

Intelligence (/intelligence)
Terms & Conditions (https://www.crexi.com/tos)

Privacy Policy (https://www.crexi.com/privacy)

Site Map (https://www.crexi.com/sitemap)